Danesh, Farshid; Ghavidel, Somayeh (2023). Landslides: Visualization of the Global Conceptual Trend. *Journal of Knowledge-Research Studies*, 2(1): 55-70.

Doi: 10.22034/jkrs.2023.55972.1024 URL: <u>https://jkrs.tabrizu.ac.ir/article\_16396.html</u> The paper is an open access and licensed under the Creative Commons CC BY NC license.



# Landslides: Visualization of the Global Conceptual Trend

Farshid Danesh<sup>1</sup>, Somayeh Ghavidel<sup>\*2</sup>

Received: March 28, 2023

# Accepted: April 19, 2023

**Purpose:** This study discovers the global knowledge structure of landslide research over the past twenty years in Researchers' research outputs.

**Methodology:** This study uses co-word analysis to determine and visualize the global structure of landslide knowledge, track the most widely used subjects, and choose the conceptual dynamics in research on landslides. This scientometric method was used to study data from the Web of Science Core Collection (WOSCC) regarding 9185 landslide research publications produced from 2000 to 2020. **Findings:** The keyword "geographic information systems (GIS)" had the highest frequency, and the phrase "landslide susceptibility" was the most often used co-word pair. Co-word analysis produced 15 thematic clusters. Cluster 8 has the highest density among the clusters, and the highest centrality was seen in Cluster 1. Most of the thematic clusters are located in the third quadrant of the strategic diagram, indicating either emerging or declining clusters. The maturity and cohesion of each cluster show their trends.

**Conclusion**: Co-word analysis, as a suitable and powerful tool, can visualize the scientific and intellectual structure of landslides and track the most used topics, and determine the conceptual dynamics and areas of Landslide research, and its results will be of great help to research and practical planners and policymakers. The results of the study significantly help researchers and applied planners and policymakers in adopting appropriate measures to reach more effective solutions in the shortest possible time. Also, develop research evaluation policies, and university managers aimed to create research evaluation policies.

**Value:**The research has also explored the complex relationships governing international studies, illuminates angles, highlights research gaps, and leads scholars and analyses. These results will pave the paths forward for planners and policymakers in organizations and centers actively addressing landslide management's strategic plans. Subsequent studies could focus on the examination of the networks of collaboration between centers and researchers, and their impacts on decision-making.

Keywords: Landslide, Scientometrics, Co-word analysis, Cluster analysis, Strategic diagram

<sup>1.</sup> Assistant Professor, Information Management Research Department, Regional Information Center for Science and Technology (RICeST), Shiraz, Iran

<sup>2.</sup> Ph.D. of knowledge and Information Science from Kharazmi university; Iran Public Library Foundation, Tehran, *Iran* (Corresponding Author) s.ghavidel@tehranpl.ir

# **Extended Abstract Introduction**

Landslide is one of the significant natural and environmental disasters that has always been a serious threat to human life (Pourghasemi et al., 2018). Landslide is also known to be a significant natural geological hazard (Wu et al., 2015). Landslides are movements of dense, unconsolidated sedimentary layers on sloping surfaces. They are significant natural events that are often hazards (Wu et al., 2015), posing threats to human lives and properties (Pourghasemi et al., 2018). Whether natural or anthropogenic, landslides have had far-reaching social, economic, and environmental impacts, have caused significant financial losses, destruction of infrastructure, and damage to natural environments, and have killed thousands of people around the world (Penna and Borga, 2013; Hess et al., 2017). They are produced from interactions of geological, geomorphological, topographical, and seismic factors that occur either slowly (developing events), or suddenly and rapidly. Landslides occur where layers become unstable (Forbes, Walters, and Farrow, 2020). The factors that drive the landslide process can be divided into two groups: conditioning factors (such as slope degree, aspect, elevation, faults, lithology, drainage density, land use, and soil) and triggering factors (for instance, precipitation events, earthquakes, and human activities) (Bailey, Reynolds and King, 2011; Abuzied et al., 2016). Landslide activity can be exacerbated by poor soil management practices (Günther et al., 2012).

Given this importance, the present study aims to represent the dynamics of thematic change, the conceptual clusters structure, the hidden patterns discovery, and the emerging issues in landslide subject area in clusters visualization.

## Methodology

The present study is an applied scientific research done through the word co-occurrence method using an analytical approach. Co-word analysis is a Scientometric tool enabling the tracking of scientific domains by providing data for visualizing their structures, concepts, and components (Ahmadi and Osareh, 2017). On the other side, Cluster analysis is a method used in co-word analysis that can be used to reveal the directions in which research areas or disciplines have taken. Co-occurrence matrices give shapes and paths to co-word analyses and the results of cluster analyses (Zhu and Zhang, 2020). Co-occurrence assumes that the words and concepts used within documents indicate their conceptual content. Therefore, by calculating similarity levels among research publications, the thematic structure of different sciences can be discerned (Giannakos et al., 2020).

Based on advice from several experts, the following search strategy was used to search the advanced Web of Science Core Collection (WOSCC).

# Findings

The 14,397 keywords from 7,138 documents indexed in WOSCC were classified and analyzed (Table 1). The keyword "geographic information systems (GIS)" had the highest frequency (612) in the literature.

the keyword "Geographic Information Systems (GIS)" is a high-frequency keyword with a frequency of 612. The terms "Landslide susceptibility," "Remote sensing," "Slope stability," and "Shallow landslides" ranked second to fifth with frequencies 357, 205, 196, and 190, respectively. The results indicate that researchers pay more attention to these keywords in this period.



Journal of Knowledge-Research Studies (JKRS)

Vol 2

Issue 1

Serial Number 3

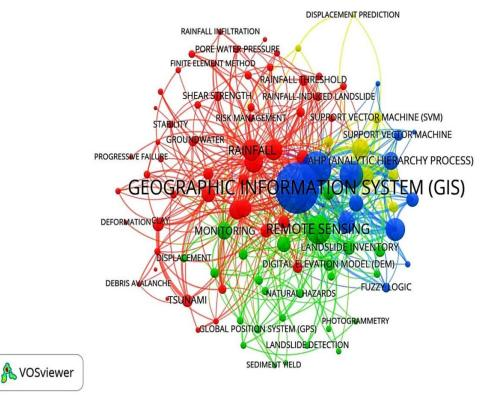


Figure 1. The network structure of high-frequency keywords in Landslide (2000-2020)

After preparing a co-word matrix based on a threshold of 5, the keywords were ranked from highest to lowest. The top third of the total are the hottest topics. The hot topics based on frequency were revealed with the VOSviewer (Figure 1). In this figure, the size of each node indicates its weight among keywords, the colors represent clusters that are formed, and the width of each line represents the relationship between keywords. Topics with the highest frequency co-occurrence are at the center of the network. Keywords around them are less frequent. The larger the size (i.e., frequency) of each node (keyword), the more important the keyword in its network.

The design and the thematic fields covered by landslide researchers and the evolution of the conceptual relationships were determined by analyzing each of the 15 clusters.

Cluster 1: "Geographic information systems (GIS)" is the most frequently used keyword. The keywords "landslide susceptibility map," "AHP," and "fuzzy logic" demonstrate the use of these methods in mapping landslide sensitivity with GIS. Cluster 2: The second most frequently used keyword was "landslide susceptibility." Three factors – "frequency ratio," "weight of evidence," and "logistic regression" – support landslide susceptibility prediction. Cluster 3: This group includes several machine-learning models used for landslide susceptibility mapping. Cluster 4: This cluster represents the technologies used for monitoring and detecting landslides. Cluster 5: This cluster is similar to Cluster 4, but focuses more on digital imaging and mapping. Cluster 6: This topic is landslide morphology and earthquakes. Cluster 7: This group regards zonal analyses of landslide risk, hazard, and vulnerability. Cluster 8: This research focuses on underwater landslides and the generation of tsunamis. Cluster 9: This focus is on the hydro-geomorphological consequences of landslides. Cluster 10: The low energy, slowly moving "landslides" involving soil creep and solifluction in clay is the nature of this group. **Cluster 11** is the largest landslide cluster with 21 keywords. In this cluster, there are many popular keywords such as "Earthquake," "Debris flow," and "Numerical Model." The



Journal of Knowledge-Research Studies (JKRS)

Vol 2

Issue 1

Serial Number 3

Journal of Knowledge-Research Studies (JKRS)

Vol 2

Issue 1

Serial Number 3

2023

various keywords in this cluster cover a variety of subject areas. Those keywords to name are "Natural hazards," "Hazard assessment," "Risk assessment," "Factor of Safety," and "Hazard map" and include a range of concepts that together make the term "landslides hazard and risk" well visible. Similar topics such as "Geomorphology," "Dendrogeomorphology," "Slopes," "Mass Movement," "Debris Avalanche," "Deformation," "Slope Failure," and "Sediment yield" include the concepts of a spectrum. In Cluster 12, which has six keywords, the keywords "Slope stability," "Pore pressure," "Groundwater," and "Liquefaction," where thematically count as "soil mechanics," and "Geotechnics." In Cluster 13, which has nine keywords, the ones such as "Rainfall Threshold," "Rainfall-Induced Landslide", "Rainfall infiltration," and "Pore water pressure," where it is soil changes that gave rise to the notion of the factors such as landslides. Cluster 14 contains two keywords: "Three Gorges Reservoir", and "Displacement Prediction." TGRA is considered necessary in Geohazard, and it is affected by landslides. The usage of this vital keyword brings to mind "Displacement Prediction of Reservoir Landslide" (Junwei, 2020). Subjects used in Cluster 15 consisted of 11 keywords, the most important of which is "Rainfall," which is very diverse. According to the topics discussed in this cluster, some of the keywords are "ERT," "Numerical simulation," "FEM," "Stability Analysis," and "Sensitivity analysis," as well as concepts related to statistical analysis, simulation, and computer modeling in a landslide. Additionally, it brings to mind some topics such as "Rainfall," "Deep-seated landslide," "loess landslide," and "landscape evolution" that can also be seen in this cluster.

## Conclusions

Co-word analysis, as a suitable and powerful tool, can visualize the scientific and intellectual structure of landslides and track the most used topics, and determine the conceptual dynamics and areas of Landslide research, and its results will be of great help to research and practical planners and policymakers. The results of the study significantly help researchers and applied planners and policymakers in adopting appropriate measures to reach more effective solutions in the shortest possible time. Also, develop research evaluation policies, and university managers aimed to create research evaluation policies.

**Value:**The research has also explored the complex relationships governing international studies, illuminates angles, highlights research gaps, and leads scholars and analyses. These results will pave the paths forward for planners and policymakers in organizations and centers actively addressing landslide management's strategic plans. Subsequent studies could focus on the examination of the networks of collaboration between centers and researchers, and their impacts on decision-making.

#### **Extended Abstract References**

Abuzied, S., Ibrahim, S., Kaiser, M., Saleema, T. (2016). Geospatial susceptibility mapping of earthquake-induced landslides in Nuweiba area, Gulf of Aqaba, Egypt. *Journal of Mountain Science (J. Mt. Sci)*, 13, 1286–1303. doi: 10.1007/s11629-015-3441-x.

Ahmadi, H., Osareh, F. (2017). Co-word Analysis Concept, Definition, and Application. *National Studies on Librarianship and Information Organization*, 28(1), 125-145. [In Persian] <u>http://nastinfo.nlai.ir/article\_1132.html</u>

Analytics, [database on the Internet]. (2020). Web of Science platform: Web of Science: Summary of Coverage. [Accessed on 18 March 2020]. Available from: https://clarivate.libguides.com/webofscienceplatform/coverage.

Arabameri, A., Saha, S., Roy, J., Chen, W., Blaschke, T., Tien Bui, D. (2020). Landslide Susceptibility Evaluation and Management Using Different Machine Learning Methods in The Gallicash River Watershed, Iran. *Remote Sensing*, 12(3), 475. doi.org/10.3390/rs12030475

- Bailey, G.N., Reynolds, S.C., King, G.C. (2011). Landscapes of human evolution: models and methods of tectonic geomorphology and the reconstruction of hominin landscapes. *Journal of human* evolution., 60(3), 257-80. doi: 10.1016/j.jhevol.2010.01.004
- Bahrami, Y., Hassani, H., Maghsoudi, A. (2020). Landslide susceptibility mapping using AHP and fuzzy methods in the Gilan province, Iran. *GeoJournal*, 86(6), 1797-1816. doi.org/10.1007/s10708-020-10162-y
- Bigdeloo, E., Makkizadeh, F. (2019). Intellectual structure of knowledge in Andrology field (2008 to 2017): A Co-word analysis. *International Journal of Reproductive BioMedicine (Iranian Journal of Reproductive Medicine)*, 17(5), 349- 360. doi.org/10.18502/ijrm.v17i5.4602 URL: http://ijrm.ir/article-1-1518-en.html
- Birkle, C., Pendlebury, D.A., Schnell, J., Adams, J. (2020). Web of Science as a data source for research on scientific and scholarly activity. *Quantitative Science Studies*, 1(1), 363–376. doi.org/10.1162/qss\_a\_00018
- Bovi, R.C., Romanelli, J.P., Caneppele, B.F., Cooper, M. (2022).Global trends in dendrogeomorphology: A bibliometric assessment of research outputs, *CATENA*,210: 1-14. doi: 10.1016/j.catena.2021.105921
- Borgatti, S.P., Everett, M.G. (2006). A graph-theoretic perspective on centrality. *Social Networks*, 28(4), 466-84. doi.org/10.1016/j.socnet.2005.11.005
- Borrelli, L., Conforti, M., Mercuri, M. (2019). LiDAR and UAV System Data to Analyze Recent Morphological Changes of a Small Drainage Basin. *ISPRS Int. J. Geo-Inf.*, 8(2), 536, 1-11. doi.org/10.3390/ijgi8120536

Callon, M., Courtial, J.P., Turner, W.A., Bauin, S. (1983). From translations to problematic networks: An introduction to co-word analysis. *Information (International Social Science Council)*, 22(2), 191-235. doi.org/10.1177/053901883022002003

- Callon, M., Courtial, J.P., Laville, F. (1991). Co-word analysis as a tool for describing the network of interactions between basic and technological research: The case of polymer chemistry. *Scientometrics*, 22(1), 155-205. doi.org/10.1007/BF02019280
- Danesh, F., Ghavidel, S. (2020a). Visualizing Human Papillomavirus Conceptual Network Evolution: A Global View. *Health Information Management*, 16(6), 1-7. [In Persian] doi.org/10.22122/him.v16i6.3990
- Danesh, F., Ghavidel, S. (2019b). Visualizing the Clusters and Dynamics of HPV Research Area. *Iran J Med Microbiol*, 13(4), 266-278. doi: 10.30699/ijmm.13.4.266
- Ding, Y., Chowdhury, G.G., Foo, S. (2001). Bibliometric cartography of information retrieval research by using co-word analysis. *Information processing & management*, 37(6), 817-842. Doi:10.1016/S0306-4573(00)00051-0
- Emmer, A. (2018). Geographies and Scientometrics of Research on Natural Hazards. *Geosciences*, 8, 382. doi: 10.3390/geosciences8100382
- Forbes, L.K., Walters, S.J., Farrow, D.E. (2020). Instability of a dense seepage layer on a sloping boundary. *Journal of Fluid Mechanics* (J. Fluid Mech), 886, 1-34. doi: 10.1017/jfm.2019.1068
- Gall, M., Nguyen, K.H., Cutter, S.L. (2015). Integrated research on disaster risk: Is it really integrated?. International Journal of Disaster Risk Reduction, 12, 255–67. doi:10.1016/j.ijdrr.2015.01.010
- Giannakos, M., Papamitsiou, Z., Markopoulos, P., Read, J., Hourcade, J.P. (2020). Mapping childcomputer interaction research through co-word analysis, International Journal of Child-Computer Interaction. *International Journal of Child-Computer Interaction*, 1-42. doi: 10.1016/j.ijcci.2020.100165
- Günther, A., Reichenbach, P., Malet, J.P., Van Den Eeckhaut, M., Hervás, J., Dashwood, C., Guzzetti, F. (2012). Tier-based approaches for landslide susceptibility assessment in Europe. *Landslides*, 10(5), 529–546. doi: 10.1007/s10346-012-0349-1
- He, Q. (1999). Knowledge discovery through co-word analysis. *Library Trends*, 48(1), 133-59. https://hdl.handle.net/2142/8267
- Hess, D.M., Leshchinsky, B.A., Bunn, M., Mason, H.B., Olsen, M.J. (2017). A simplified threedimensional shallow landslide susceptibility framework considering topography and seismicity. *Landslides*, 1–21. doi: 10.1007/s10346-017-0810-2
- Hu, C.P., Hu, J.M., Deng, S.L., Liu, Y. (2013). A co-word analysis of library and information science in China. *Scientometrics*, 97(2), 369-382. doi: 10.1007/s11192-013-1076-7



Journal of Knowledge-Research Studies (JKRS)

Vol 2

Issue 1

Serial Number 3

- Junwei, M., Xiaoxu, N., Huiming, T., et al. (2020). Displacement Prediction of a Complex Landslide in the Three Gorges Reservoir Area (China) Using a Hybrid Computational Intelligence Approach. *Complexity*, 1, 1-15. <u>doi: 10.1155/2020/2624547</u>
- Kumar, S., Jan, J.M. (2012). Discovering Knowledge Landscapes: An Epistemic Analysis of Business and Management Field in Malaysia. *Procedia-Social and Behavioral Sciences*, 65, 1027-1032. doi: <u>10.1016/j.sbspro.2012.11.237</u>
- Kornejady, A., Ownegh, M., Sadoddin, A. (2015). Landslide Risk and Hazard Zonation. Journal of Emergency Management, 4(1), 51-62. doi: 20.1001.1.23453915.1394.4.1.4.2
- Law, J., Bauin, S., Courtial, J., Whittaker, J. (1988). Policy and the mapping of scientific change: A co-word analysis of research into environmental acidification. *Scientometrics*, 14(3-4), 251-64. doi: 10.1007/BF02020078
- Lee, B., Jeong, Y.I. (2008). Mapping Korea's national R&D domain of robot technology by using the co-word analysis. *Scientometrics*, 77(1), 3-19. doi: 10.1007/s11192-007-1819-4
- Li, L., Liu, Y., Zhu, H., Ying, S., Luo, Q.,...& Shen, H.A. (2017). bibliometric and visual analysis of global geo-ontology research. *Computers & Geosciences*, 99, 1-10. doi: <u>10.1016/j.cageo.2016.10.006</u>
- Liao, H.C., Tang, M., Luo, L., Li, C.Y., Chiclana, F., Zeng, X.J. (2018). A bibliometric analysis and visualization of medical big data research. *Sustainability*, 10(2), 166. doi: <u>10.3390/su10010166</u>
- Liu, X., Zhan, F.B., Hong, S., et al. (2012a). A bibliometric study of earthquake research: 1900–2010. *Scientometrics*, 92, 747–765. <u>doi: 10.1007/s11192-011-0599-z</u>
- Liu, G.Y., Hu, J.M., Wang, H.L. (2012b). A co-word analysis of digital library field in China. *Scientometrics*, 91(1), 203-217. doi: 10.1007/s11192-011-0586-4
- Luo, X., Lin, F., Zhu, S., Yu, M., Zhang, Z., Meng, L., et al. (2019). Mine landslide susceptibility assessment using IVM, ANN and SVM models considering the contribution of affecting factors. *PLoS ONE*, 14(4), e0215134. doi: 10.1371/journal.pone.0215134
- Makkizadeh, F. (2019). Intellectual structure of knowledge in Nanomedicine field (2009 to 2018): A Co-Word Analysis. *Nanomedicine Research Journal*, 4(2), 101-110. doi: 10.22034/nmrj.2019.02.007.
- Melcer, E., Nguyen, T.H.D, Chen, Z., Canossa, A., El-Nasr, M.S., Isbister, K. (2015). Games research today: Analyzing the academic landscape, 2000-2014. The 10th International Conference on the Foundations of Digital Games. Pacific Grove, USA, June 22-25. <u>https://www.researchgate.net/publication/278678569</u>
- Matjaž, M. (2018). The bibliometric impact of books published by the International Consortium on Landslides. *Landslides*, 15, 1459–1482. doi: 10.1007/s10346-018-1019-8
- Matjaž, M. (2017). Landslides: a top international journal in geological engineering and engineering geology?. *Landslides*, 14, 1827–1838. doi: 10.1007/s10346-017-0869-9
- Milia MFederico, M. (2021). Global trends, Local threads. The Thematic Orientation of Renewable Energy Research in Mexico and Argentina between 1992 and 2016. *Journal* of Scientometric Research, 10(1s), 32-45. doi: 10.5530/jscires.10.1s.20
- Mostafa, M. (2020). A knowledge domain visualization review of thirty years of halal food research: Themes, trends and knowledge structure. *Trends in Food Science & Technology*. Journal Pre-proof. doi:10.1016/j.tifs.2020.03.022
- Neff, M.W., Corley, E.A. (2009). Thirty-five years and 160,000 articles: A bibliometric exploration of the evolution of ecology. *Scientometrics*, 80(3), 657-682. doi: 10.1007/s11192-008-2099-3
- Ouyan , W., Wang, Y., Lin, C., He, M., Hao, F., Liu, H., Zhu, W. (2018). Heavy metal loss from agricultural watershed to aquatic system: A scientometrics review. *The science of the total environment*, 637-638, 208-220. doi: 10.1016/j.scitotenv.2018.04.434.
- Penna, D., Borga, M. (2013). Natural Hazards Assessment in Mountainous Terrains of Europe: Landslides and Flash Floods. *Climate Vulnerability*, 5, 229–239. doi: 10.1016/B978-0-12-384703-4.00524-4



- Vol 2
- Issue 1

Serial Number 3

- Pourghasemi, H.R., Teimoori Yansari, Z., Panagos, P., Pradhan, B. (2018). Analysis and evaluation of landslide susceptibility: a review on articles published during 2005–2016 (periods of 2005– 2012 and 2013–2016). Arabian Journal of Geosciences (Arab J Geosci), 11, 193-103. doi: 10.1007/s12517-018-3531-5
- Qin, J.H., Wang, J.J., Ye, F.Y. (2019). A Metric Approach to Hot Topics in Biomedicine via Keyword Co-occurrence. *Journal of Data and Information Science*, 4(4), 13-25. doi: 10.2478/jdis-2019-0018
- Reyes-Carmona, C., Barra, A., Galve, J.P., Monserrat, O., Pérez-Peña, J.V., Mateos, R.M., et al. (2020). Sentinel-1 DInSAR for Monitoring Active Landslides in Critical Infrastructures: The Case of the Rules Reservoir (Southern Spain). *Remote Sensing*, 12(5), 809. doi: 10.3390/rs12050809
- Ryan, G.W., Bernard, H.R. (2003). Techniques to Identify Themes Kumar S & Jan. *Field Methods*, 15(1), 85-109. doi: 10.1177/1525822X02239569
- Seif, A., Mahmoodi, T. (2014). Lidar sensors and its applications. Scientific- Research Quarterly of Geographical Data (SEPEHR), 23(89), 72-80. [In Persian] dor: 20.1001.1.25883860.1393.23.89.11.3
- Shen, S., Cheng, C., Yang, J., Yang, S. (2018). Visualized analysis of developing trends and hot topics in natural disaster research. PLOS ONE, 13(1): e0191250. doi: 10.1371/journal.pone.0191250
- Soheili, F., Shaban, A., Khasseh, A. (2016). Intellectual Structure of Knowledge in Information Behavior: A Co-Word Analysis. *Human Information Interaction (Human Info Interact)*, 2(4), 21-36. [In Persian] URL: <u>http://hii.khu.ac.ir/article-\-YFFF-fa.html</u>
- Wasserman, S., Faust, K. (1994). Social network analysis: Methods and applications. Boston: Cambridge University Press. doi: 10.1017/CB09780511815478
- Wang, Y., Liu, W., Li, G., Yan, W., Gao, G. (2019). A Bibliometric Analysis of Soil and Water Conservation in the Loess Tableland-Gully Region of China. *Water*, 11, 20. doi: <u>10.3390/w11010020</u>
- Wang, X., Inaba, M. (2009). Analyzing structures and evolution of digital humanities based on correspondence analysis and co-word analysis. Art research, 9, 123-134. doi: 10.34382/00007711
- Wu, X., Chen, X., Zhan, F.B., Hong, S. (2015). Global research trends in landslides during 1991–2014: a bibliometric analysis. *Landslides*, 12, 1215-1226. doi: 10.1016/j.nhres.2022.02.001
- Yaqun, W.U., Shuangshuang, L.I., Junping, Y., Chengbo, W. (2020). Universities and geographical research development in China based on the bibliometrics analysis. *Acta Geographica Sinica*, 75(2), 302-317. doi: 10.11821/dlxb202002007
- Yang, J., Cheng, C.X., Song, C.Q., Shen, S., Ning, X. (2019). Visual analysis of the evolution and focus in a Landslide research field. *Journal of Mountain Science*, 16(5), 991-1004. doi: 10.1007/s11629-018-5280-z
- Yang Z, Liu C, Nie R, Zhang W, Zhang L, Zhang Z, Li W, Liu G, Dai X, Zhang D, Zhang M, Miao S, Fu X, Ren Z, Lu H. (2022). Research on Uncertainty of Landslide Susceptibility Prediction— Bibliometrics and Knowledge Graph Analysis. *Remote Sensing*, 14(16):3879. doi: 10.3390/rs14163879
- Zeinoun, P., Maalouf, F.T., Meho, L.I. (2020). The Arab Region's Contribution to Global Mental Health Research (2009–2018): A Bibliometric Analysis. Front. Psychiatry, 11,182. doi: 10.3389/fpsyt.2020.00182
- Zhuang, Y., Du, C., Zhang, L., Du, Y., Li, S. (2015). Research trends and hotspots in soil erosion from 1932 to 2013: a literature review. *Scientometrics*, 105, 743–758. doi: 10.1007/s11192-015-1706-<u>3</u>
- Zhu, X., Zhang, Y. Co-word analysis method based on meta-path of subject knowledge network. Scientometrics 123, 753–766 (2020). doi: 10.1007/s11192-020-03400-0
- Zong, Q.J., Shen, H.Z., Yuan, Q.J., Hu, X.W., Hou, Z.P., Deng, S.G. (2013). Doctoral dissertations of Library and Information Science. Scientometrics, Springer; Akadémiai Kia



Vol 2

Issue 1

Serial Number 3

معاملت : والن تروين

Danesh, Farshid; Ghavidel, Somayeh (2023). Landslides: Visualization of the Global Conceptual Trend. *Journal of Knowledge-Research Studies*, 2(1): 55-70.

Doi: 10.22034/jkrs.2023.55972.1024 URL: <u>https://jkrs.tabrizu.ac.ir/article\_16396.html</u> The paper is an open access and licensed under the Creative Commons CC BY NC license.



# Landslides: visualization of the global conceptual trend

Farshid Danesh<sup>1</sup>, Somayeh Ghavidel<sup>\*2</sup>

**Purpose:** This study discovers the global knowledge structure of landslide research over the past twenty years in Researchers' research outputs.

**Methodology:** This study uses co-word analysis to determine and visualize the global structure of landslide knowledge, track the most widely used subjects, and choose the conceptual dynamics in research on landslides. This scientometric method was used to study data from the Web of Science Core Collection (WOSCC) regarding 9185 landslide research publications produced from 2000 to 2020. **Findings:** The keyword "geographic information systems (GIS)" had the highest frequency, and the phrase "landslide susceptibility" was the most often used co-word pair. Co-word analysis produced 15 thematic clusters. Cluster 8 has the highest density among the clusters, and the highest centrality was seen in Cluster 1. Most of the thematic clusters are located in the third quadrant of the strategic diagram, indicating either emerging or declining clusters. The maturity and cohesion of each cluster show their trends.

**Conclusion:** Co-word analysis, as a suitable and powerful tool, can visualize the scientific and intellectual structure of landslides and track the most used topics, and determine the conceptual dynamics and areas of Landslide research, and its results will be of great help to research and practical planners and policymakers. The results of the study significantly help researchers and applied planners and policymakers in adopting appropriate measures to reach more effective solutions in the shortest possible time. Also, develop research evaluation policies, and university managers aimed to create research evaluation policies.

**Value:**The research has also explored the complex relationships governing international studies, illuminates angles, highlights research gaps, and leads scholars and analyses. These results will pave the paths forward for planners and policymakers in organizations and centers actively addressing landslide management's strategic plans. Subsequent studies could focus on the examination of the networks of collaboration between centers and researchers, and their impacts on decision-making.

Keywords: Landslide, Scientometrics, Co-word analysis, Cluster analysis, Strategic diagram Article type: Research article

<sup>1.</sup> Assistant Professor, Information Management Research Department, Regional Information Center for Science and Technology (RICeST), Shiraz, Iran

<sup>2.</sup> Ph.D. of knowledge and Information Science from Kharazmi university; Iran Public Library Foundation, Tehran, *Iran* (Corresponding Author) s.ghavidel@tehranpl.ir

#### **1.Introduction**

Landslide is one of the significant natural and environmental disasters that has always been a serious threat to human life (Pourghasemi et al., 2018). Landslide is also known to be a significant natural geological hazard (Wu et al., 2015). Landslides are movements of dense, unconsolidated sedimentary layers on sloping surfaces. They are significant natural events that are often hazards (Wu et al., 2015), posing threats to human lives and properties (Pourghasemi et al., 2018). Whether natural or anthropogenic, landslides have had far-reaching social, economic, and environmental impacts, have caused significant financial losses, destruction of infrastructure, and damage to natural environments, and have killed thousands of people around the world (Penna and Borga, 2013; Hess et al., 2017). They are produced from interactions of geological, geomorphological, topographical, and seismic factors that occur either slowly (developing events), or suddenly and rapidly. Landslides occur where layers become unstable (Forbes, Walters, and Farrow, 2020). The factors that drive the landslide process can be divided into two groups: conditioning factors (such as slope degree, aspect, elevation, faults, lithology, drainage density, land use, and soil) and triggering factors (for instance, precipitation events, earthquakes, and human activities) (Bailey, Reynolds and King, 2011; Abuzied et al., 2016). Landslide activity can be exacerbated by poor soil management practices (Günther et al., 2012).

Specialists have used computational modeling to assess landslide potential, to identify the causes of the deadliest landslides, or to mitigate unexpected landslides. Publications reporting the results of scientific research are abundant in scientific databases. Co-word analysis is an efficient content-analysis technique. It assesses word co-occurrence patterns and can be used to identify the relationships between networks, ideas, concepts, terminology, and subjects (Callon et al., 1983; Callon, Courtial, and Laville, 1991; He, 1999). Thus, visualization has been used to discover the structures of science. Beyond discernment of the forms of thematic networks, the processes of identification of the prominent and critical issues of subject areas, viewing the gradual evolution of a realm of science, and revealing the connections of concepts in a particular field of science are essential abilities (Bredillet, 2006; Wang and Inaba, 2009; Kumar and Jan, 2012; Wang et al., 2019). Co-word analysis can also be used to determine the array of subjects, trends, and most important concepts present in the works of specific scholars (Ryan and Bernard, 2003; Kumar and Jan, 2012). Hence, combining analyses of keywords, clusters, networks, and clustering positions can make visible the conceptual structures of research (Callon et al., 1983; Callon, Courtial, and Laville, 1991).

Given this importance, the present study aims to represent the dynamics of thematic change, the conceptual clusters structure, the hidden patterns discovery, and the emerging issues in landslide subject area in clusters visualization. To discover and identify conceptual relationships in scientific research in Landslide and to present a more comprehensive picture of the above subject area, the present study focuses on 1. hierarchical clusters and visualizing clustering, 2. presenting top keywords, and 3. drawing strategic charts. By clarifying the basic, emphatic concepts and thematic tendencies through interaction between keywords in scientific research, experts who are considered the appropriate criterion for assessing the progress of science will help policymakers and researchers in this way. This study also identifies the strengths and weaknesses of this research subject area, besides the discovery of the necessary potentialities, its main concerns and challenges, and the analysis of opportunities that experts, planners, decision-makers, and policymakers face. It also helps in identifying the neglected, emerging, or mature aspects of research work to form and use it to support this category. Given the strategic importance of this research, the lack of comprehensive evaluations of it, and the need to study the approaches to studying landslides via conceptual clusters, there is an urgent for this type of study. Finally, heading toward greater scientific effectiveness to achieve solutions in the shortest possible time is the way forward for planners, decision-makers, and policymakers. Given the strategic importance of this research and the lack of such



Journal of Knowledge-Research Studies (JKRS)

Vol 2

Issue 1

Serial Number 3

comprehensive study with such approach and method, coherence and also the analysis of emerging events in landslides conceptual clusters that annually cause severe and irreparable damages to communities around the world, the urgent doing such research has been felt more than ever.

Many researchers have used the scientometric and word co-occurrence analysis tools as one of the most essential methods for examining the conceptual network in different fields. Through this article, some important and related backgrounds regarding scientific analysis with an analytical approach will be reviewed.

A literature review shows that there is a diversity of studies using scientometric techniques. They include studies of children's interactions with computers (Giannakos et al., 2020), conceptual networks of human papillomavirus (HPV) research (Danesh and Ghavidel, 2020a), geographical studies (Yaqun et al., 2020), studies of halal food (Mostafa, 2020), mental health research (Zeinoun, Maalouf and Meho, 2020), andrology research (Bigdeloo and Makkizadeh, 2019), visualization of clusters in and the dynamics of HPV research (Danesh and Ghavidel, 2020b), soil and water conservation studies (Wang et al., 2019), biomedical keywords analyses (Qin, Wang and Ye, 2019), nanomedicine research (Makkizadeh, 2019), the study of big data in medicine (Liao et al., 2018), natural hazards research (Emmer, 2018), natural disasters research (Shen et al., 2018), the analyses of heavy metals in agricultural soils and aquatic systems (Ouyan et al., 2018), global geo-ontology research (Li et al., 2017), soil erosion studies (Zhuang et al., 2015), examination of citation networks in hazards and vulnerability research (Gall, Nguyen and Cutter, 2015), and studies of earthquakes (Liu et al., 2012a), Others have employed scientometric semantic cluster analysis to study landslide citations from 1977 to 2015 (Yang et al., 2019), from an international consortium on landslides (Matjaž, 2018a), from a review of landslide-focused journals (Matjaž, 2017), from a bibliographic analysis of the global landslide research trends (Wu et al, 2015), and from hazard and risk mapping of landslides.

In line with the above studies, there have also been some other ones (550 maps) using Scientometrics and about landslide fields, including Semantic Cluster Analysis and Landslide Citations from 1977 to 2015 (Yang et al., 2019), International Consortium on Landslides (Matjaž, 2018), The Review of Landslide Journals (Matjaž, 2017), The Bibliographic Analysis of The Global Research Trends In Landslide (Wu et al. 2015) and The Drawing Of Hazard And Risk Maps related to landslides.

Yang et al.'s (2019), study using co-word analysis to study earthquake research provides a template for our study. Still, there are significant differences in our approach, which include: We have modified searching strategies and improved efficiency. Yang et al. (2019), used the Science Citation Index (SCI). This study is based on the Web of Science Core Collection. Yang et al. (2019), focused on the keywords of the study populations, whereas we also included examinations of the methodologies, countries of origin, and keywords co-occurrence. We also used different statistics and software to analyze the data. Yang et al.'s (2019), evaluations were based on three indicators: the mean, the silhouettes, and the annual modularity of cluster members. In the present study, our analysis, the capabilities of the Co-word analysis technique, and strategic diagram have been used for New and different explanations. Yang et al.'s (2022), also analyzed the four main topics in studies related to Landslide Susceptibility Prediction using data mining tools and bibliometric analysis methods, 600 documents that have been indexed in the Web of Science and Scopus databases over the past 40 years. The results of this research had good suggestions for improving the prediction accuracy of landslide disaster susceptibility. In this paper, it was found that various coupling models, integration models, and hybrid models have more advantages in model fitting and prediction performance. Still, these models often make the model design and calculation complicated. Therefore, it is suggested that when multiple models need to be involved in landslide disaster analysis, the model shall be simplified as much as possible while ensuring accuracy and reliability to promote the



Journal of Knowledge-Research Studies (JKRS)

Vol 2

Issue 1

Serial Number 3

application of the model and guide the work and practice of landslide disaster prevention and control. In another study, Lima et al.'s (2022) evaluated the texts on landslide susceptibility in 2585 DdLSM publications (from 1985 to 2020) that were indexed in the Web of Science database using bibliometric analysis and machine learning approaches (classification techniques). This article has shown, the outcomes of landslide susceptibility maps generated through DdLSM are highly reliant on many factors. Bovi (2022) also studied the emerging global trends of dendrogeomorphology in 286 articles in Web of Science and Scopus (1900 to 2020) using bibliometric evaluation methods. Topics such as soil erosion, debris flow, landslide, flood/flashflood, snow avalanche, and rockfall activity were identified as among the issues discussed in dendrogeomorphology.

The primary purpose of this study is to discover the clusters, and the dynamics of landslide research. To achieve this, we sought to determine the ranks of keywords based on co-word analysis, the top co-word pairs, the emergence of "hot" topics based on keyword frequencies, subject clusters using cluster analysis, and the densities and centralities of clusters. The maturity or coherence of thematic clusters was revealed using strategic diagramming of landslide research.

#### 2.Methodology

The present study is an applied scientific research done through the word co-occurrence method using an analytical approach. Co-word analysis is a Scientometric tool enabling the tracking of scientific domains by providing data for visualizing their structures, concepts, and components (Ahmadi and Osareh, 2017). On the other side, Cluster analysis is a method used in co-word analysis that can be used to reveal the directions in which research areas or disciplines have taken. Co-occurrence matrices give shapes and paths to co-word analyses and the results of cluster analyses (Zhu and Zhang, 2020). Co-occurrence assumes that the words and concepts used within documents indicate their conceptual content. Therefore, by calculating similarity levels among research publications, the thematic structure of different sciences can be discerned (Giannakos et al., 2020).

Based on advice from several experts, the following search strategy was used to search the advanced Web of Science Core Collection (WOSCC).

TI= (Landslide\*)) AND LANGUAGE: (English) AND DOCUMENT TYPES: (Article) Indexes=SCI-EXPANDED, SSCI, A&HCI, CPCI-S, CPCI-SSH, BKCI-S, BKCI-SSH, ESCI, CCR-EXPANDED, IC Timespan=2000-2020.

WOSCC is the world's most authoritative citation database (Birkle et al., 2020). WOSCC contains data for all scientific publications since 1900 with complete citation and reference indexing. It allows for the downloading of data that far outweighs the information available from other databases (Analytics, 2020).

The population of publications was 9185 articles published between 2000 and 2020. This period was chosen to depict the most recent developments in this subject area. From this population, 14,397 keywords were extracted. The keywords were ranked by frequency. The VOSviewer 1.6.13 was used to visualize the keywords. The top one-third of the keywords were identified as the core. The second third of the keywords were classified as close to thecenter. From the set of 14,397 keywords, 101 had frequencies of at least 20.

After integrating the keywords, it is necessary to select a threshold for preparing the matrix and then analyzing the word co-occurrence. Though several points have been used to determine the top keywords for analysis in other co-word studies (Liu, Hu, and Wang, 2012b; Hu et al., 2013), the matrix threshold was set to 5 by Bradford's law. The co-word matrix was created with Ravar Matrix: Ravar PreMap, and was used to generate a correlation or co-occurrence matrix that was transferred to SPSS16. Of the multivariate statistical methods, hierarchical clustering can be used to identify the clustering of keywords to reveal the relationships between them. Ward's hierarchical clustering criterion-generating method was applied, and the squared



Journal of Knowledge-Research Studies (JKRS)

Vol 2

Issue 1

Serial Number 3

Euclidean distance for each co-word cluster was calculated. Co-word clusters were visualized with a dendrogram. With this, the analysis generated 15 clusters. This method has been used to analyze hierarchical clusters in other co-word analysis studies (Ding, Chowdhury, and Foo, 2001; Lee and Jeong, 2008; Neff and Corley, 2009; Zong et al., 2013).

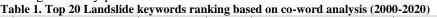
The centrality and density characteristics of the co-word matrix network were displayed with UCINET 6.689 as a strategic diagram, in which the x-axis represents centrality and the y-axis represents density (Hu et al., 2013; Melcer et al., 2015). This revealed the evolution and trends of landslide research. The more critical a keyword cluster is, the higher its centrality. The more mature it is, the higher its density will be.

# **3.Findings**

# Ranking landslide research keywords based on co-word analysis

The 14,397 keywords from 7,138 documents indexed in WOSCC were classified and analyzed (Table 1). The keyword "geographic information systems (GIS)" had the highest frequency (612) in the literature. The top 20 keywords indicate the terms that researchers used most often during the study period.

Rank	Keywords	Frequency	Rank	Keywords	Frequency
1	Geographic Information Systems (GIS)	612	11	Monitoring	137
2	landslide susceptibility	357	12	Submarine landslide	131
3	Remote sensing	205	13	Landslide dam	122
4	Slope stability	196	14	Numerical Model	115
5	shallow landslides	190	15	landslide Susceptibility Map	111
6	Rainfall	182	16	Tsunami	102
7	Earthquake	179	17	Frequency ratio (FR)	102
8	Debris flow	164	18	Artificial Neural Network (ANN)	93
9	Logistic regression (LR)	162	19	Light Detection and Ranging (LIDAR)	93
10	Susceptibility	139	20	Early Warning System	86





Journal of Knowledge-Research Studies (JKRS)

Vol 2

Issue 1

Serial Number 3

2023

As can be seen in Table 1, the keyword "Geographic Information Systems (GIS)" is a highfrequency keyword with a frequency of 612. The terms "Landslide susceptibility," "Remote sensing," "Slope stability," and "Shallow landslides" ranked second to fifth with frequencies 357, 205, 196, and 190, respectively. The results indicate that researchers pay more attention to these keywords in this period.

# 3-1.Ranking high-frequency co-word pairs in landslide research from 2000 to 2020

Co-word coupling was measured based on the common occurrence of the keyword pairs in publications, assuming each couple had conceptual closeness. The couples were ranked (Table 2). The top 20 illustrate the most often associated concepts, methods, or technologies in landslide research during this period. The keyword pair of "geographic information systems" and "landslide susceptibility" had the highest frequency (139 appearances).

Table 2. The top 20 landslide-research co-word pairs (2000-2020	Table 2	. The top	20 landslide-res	search co-word	pairs	(2000-2020)
---	---------	-----------	------------------	----------------	-------	-------------

Rank	Keywords	Frequency of co- Word pairs
1	Geographic Information Systems (GIS)** Landslide Susceptibility	139

2	Remote Sensing ** Geographic Information Systems (GIS)	100
3	Susceptibility ** Geographic Information Systems (GIS)	59
4	Frequency Ratio (FR)** Geographic Information Systems (GIS)	57
5	Landslide Susceptibility ** Logistic Regression	50
6	Logistic Regression ** Geographic Information Systems (GIS)	49
7	Artificial Neural Network (Ann)** Geographic Information Systems (GIS)	38
8	Landslide Susceptibility Map** Geographic Information Systems (GIS)	35
9	Submarine Landslide ** Tsunami	34
10	Shallow Landslides ** Geographic Information Systems (GIS)	16
11	Rainfall ** Shallow Landslides	15
12	Light Detection and Ranging (LIDAR)** Geographic Information Systems (GIS)	15
13	Slope Stability ** Rainfall	14
14	Earthquake ** Geographic Information Systems (GIS)	14
15	Numerical Model ** Tsunami	12
16	Debris Flow ** Rainfall	11
17	Monitoring ** Early Warning System	11
18	Early Warning System ** Rainfall Threshold	9
19	Landslide Dam ** Debris Flow	8
20	Tsunami ** Earthquake	5



Vol 2

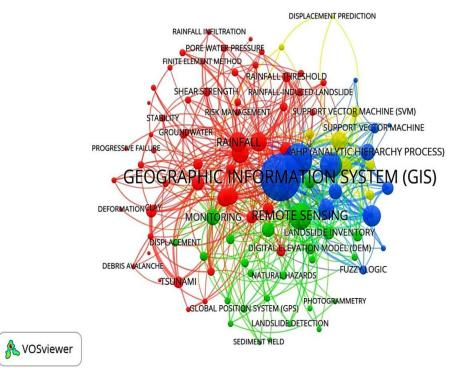
Issue 1

Serial Number 3

2023

# 3-2.Ranking and determining hot topics in landslide research

After preparing a co-word matrix based on a threshold of 5, the keywords were ranked from highest to lowest. The top third of the total are the hottest topics. The hot topics based on frequency were revealed with the VOSviewer (Figure 1). In this figure, the size of each node indicates its weight among keywords, the colors represent clusters that are formed, and the width of each line represents the relationship between keywords. Topics with the highest frequency co-occurrence are at the center of the network. Keywords around them are less frequent. The larger the size (i.e., frequency) of each node (keyword), the more important the keyword in its network.



#### Figure 1. The network structure of high-frequency keywords in Landslide (2000-2020)

# 3-3. The structure of the landslide research based on cluster analysis

Using SPSS, the hierarchical clustering analysis was run. A dendrogram displaying the clustering of the keywords was created (Figure 2). Fifteen thematic clusters were formed.

The design and the thematic fields covered by landslide researchers and the evolution of the conceptual relationships were determined by analyzing each of the 15 clusters (Table 3). Cluster 1: "Geographic information systems (GIS)" is the most frequently used keyword. The keywords "landslide susceptibility map," "AHP," and "fuzzy logic" demonstrate the use of these methods in mapping landslide sensitivity with GIS. Cluster 2: The second most frequently used keyword was "landslide susceptibility." Three factors - "frequency ratio," "weight of evidence," and "logistic regression" - support landslide susceptibility prediction. Cluster 3: This group includes several machine-learning models used for landslide susceptibility mapping. Cluster 4: This cluster represents the technologies used for monitoring and detecting landslides. Cluster 5: This cluster is similar to Cluster 4, but focuses more on digital imaging and mapping. Cluster 6: This topic is landslide morphology and earthquakes. Cluster 7: This group regards zonal analyses of landslide risk, hazard, and vulnerability. Cluster 8: This research focuses on underwater landslides and the generation of tsunamis. Cluster 9: This focus is on the hydro-geomorphological consequences of landslides. Cluster 10: The low energy, slowly moving "landslides" involving soil creep and solifluction in clay is the nature of this group. Cluster 11 is the largest landslide cluster with 21 keywords. In this cluster, there are many popular keywords such as "Earthquake," "Debris flow," and "Numerical Model." The various keywords in this cluster cover a variety of subject areas. Those keywords to name are "Natural hazards," "Hazard assessment," "Risk assessment," "Factor of Safety," and "Hazard map" and include a range of concepts that together make the term "landslides hazard and risk" well visible. Similar topics such as "Geomorphology," "Dendrogeomorphology," "Slopes," "Mass Movement," "Debris Avalanche," "Deformation," "Slope Failure," and "Sediment vield" include the concepts of a spectrum. In Cluster 12, which has six keywords, the keywords



Journal of Knowledge-Research Studies (JKRS)

Vol 2

Issue 1

Serial Number 3

"Slope stability," "Pore pressure," "Groundwater," and "Liquefaction," where thematically count as "soil mechanics," and "Geotechnics." In Cluster 13, which has nine keywords, the ones such as "Rainfall Threshold," "Rainfall-Induced Landslide", "Rainfall infiltration," and "Pore water pressure," where it is soil changes that gave rise to the notion of the factors such as landslides. **Cluster 14** contains two keywords: "Three Gorges Reservoir", and "Displacement Prediction." TGRA is considered necessary in Geohazard, and it is affected by landslides. The usage of this vital keyword brings to mind "Displacement Prediction of Reservoir Landslide" (Junwei, 2020). Subjects used in **Cluster 15** consisted of 11 keywords, the most important of which is "Rainfall," which is very diverse. According to the topics discussed in this cluster, some of the keywords are "ERT," "Numerical simulation," "FEM," "Stability Analysis," and "Sensitivity analysis," as well as concepts related to statistical analysis, simulation, and computer modeling in a landslide. Additionally, it brings to mind some topics such as "Rainfall," "Deep-seated landslide," "loess landslide," and "landscape evolution" that can also be seen in this cluster.



Journal of Knowledge-Research Studies (JKRS)

Vol 2

Issue 1

Serial Number 3

Partial and an analysis of a second and a second and a second and a second and a second a sec		D	endrogram using Ward Linkage
ion       i		9	Rescaled Distance Cluster Combine 5 10 15 20 21
Decomposition of property into the propery into the property into the property into the property into the p			
Index (action)       Image: Action (action)       Image: Ac	GEOGRAPHIC INFORMATION SYSTEM (GIS)		
ALTE CALL VIEW LEARANCE VIEW CONSTRAINTS (ARC) (ACC) (			Cluster 1
Intelligition with the property interval       Image: propery interval       Image: property interval	AHP (ANALYTIC HIERARCHY PROCESS)	21	
Intelligition with the property interval       Image: propery interval       Image: property interval	SUSCEPTIBILITY MAP		
AMBGENT POR INCIDENCE         30         4	FREQUENCY RATIO (FR)		Cluster 2
IMAGENESS LEARNENSE       4	LANDSLIDE SUSCEPTIBILITY		
AMERGENERAL MEDITAL REPORT (GAM) UNITED TO MARKET (GA	MACHINE LEARNING	47	
LLAPEDICT VECTOR MACHINE (SYM) 40 AUDENCIAT VECTOR MACHINE (SYM) 50 CURLACEMENT			Cluster 3
Landers Vesser V	SUPPORT VECTOR MACHINE (SVM)		
MODEL       MODEL       Note       Cluster 4         MUSERAL       Note       MODEL       Cluster 4	LANDSLIDE SUSCEPTIBILITY MAP		
Dut.Data. Production WY TEPS (GMS)       Image: Section WY TEPS (GMS)         UNITABLE SECTION SERVICE READS       Image: Section WY Teps (GMS)         UNITABLE SECTION SERVICE READS       Image: Section WY Teps (GMS)         UNITABLE SECTION SEC	SUPPORT VECTOR MACHINE	11	
DVMINISTIC ADDRETURE ADJAN (BAD)         SA           VALUATION	DISPLACEMENT		Cluster 4
DVMINISTIC ADDRETURE ADJAN (BAD)         SA           VALUATION	GLOBAL POSITION SYSTEM (GPS)		
DETERMINENT DETERMINENT         0	SYNTHETIC APERTURE RADAR (SAR)	54 H	
InterCoolPractices Transmission of the second secon	LANDSLIDE MONITORING		
InterCoolPractices Transmission of the second secon	UNMANNED AERIAL VEHICLE (UAV)	70	
ave interversion and in	PHOTOGRAMMETRY		Cluster 5
LANDELGE EFTERTON US OUTLAL EXCATONOLOGE OUTLAL EXCATONOLOGE CONTRACTON US OUTLAL EXCATONOLOGY CONTRACTON US			
Diotrals BLEVATION MODEL CERM) 22 CINADE STATEMENT MODEL CERM) 22 CINADE STATEMENT MODEL CERM) 22 CINADE STATEMENT MODEL CERMS 23 CINADE STATEMENT C	LIGHT DETECTION AND RANGING (LIDAR)	10	
CHANGE DEFECTION       07       07       0       0       0         ENANCE PROJUCED LANDELUE       37       0       0       0       0         ENANCE PROJUCED LANDELUE       37       0       0       0       0         ENANCE PROJUCED LANDELUE       37       0       0       0       0       0         ENANCE PROJUCED LANDELUE       0       0       0       0       0       0       0         ENANCE PROJUCED LANDELUE       0	DIGITAL ELEVATION MODEL (DEM)		
TOPORALITY       B0       Cleater 6         MARTINEALINE AND CLANDELDE       10       Cleater 6         MARTINEALINE AND CONTON       10       Cleater 6         LANSELDE HALZAND       10       Cleater 7         TOLADATION       10       Cleater 7         TELMANNELDADE COMM       10       Cleater 10         TRISK MANASSEMENT       10       Cleater 10         TALZAND MAP       10       Cleater 11         TALZAND MAP       10       10       Cleater 11         TALSANDANAP       10       10       10       Cleater 11         TALSANDANAP       10       10       10       10	CHANGE DETECTION	67	
LANCE INFOLIONED LANDELIDE MUSCENTRALE INFOLORIDE LANDELIDE MUSCENTRALE INFOLORIDE LANDELIDE MUSCENTRALE INFOLORIDE LANDELIDE ANDELIDE HAZAND ZONATION EARTHOLASE TRIGOGRED LANDELIDE EARTHOLASE TRIGOGRED TRIGOGRED TO EARTHOLASE TR	LANDSLIDE INVENTORY		
BLUEGENTIELITY       10         MULABUSING       HAZARD ZONATION         EARDING       0         MANDRING       10	EARTHQUAKE-INDUCED LANDSLIDE	37	Cluster 6
MARPHOD       E       Cluster 7         EARDELIGE HAZARD ZONATION       E       Cluster 7         EARDELIGE TRACENDENCE CANDERINEY       E       Cluster 7         ELANDELIGE TRACENDENCE       E       Cluster 7         LANDELIGE RISK       E       Cluster 7         LANDELIGE RISK       E       Cluster 7         ELEMANTINE ANDELIGE       E       Cluster 10         ELEMANTINE ANDELIGE       E       Cluster 11         ELEMANTINE ANDELIGE       E       E       Cluster 11         ELEMANTINE ELEMANTINE       E       E       Cluster 11	SUSCEPTIBILITY	10	
LANGELDE HAZAND ZONATION GATTIGUARSTROGENIE LANGELDES LANGELDE RICKARD LANGELDE AN LANGELDE RICKARD LANGELDE AN LANGELDE RICKARD LANGELDE AN LANGELDE AN LANGE	MAPPING		
DAMENDALARE FINITION ASSESSMENT 20 LANGELOE RESK LANGELOE RESK LANGELOE RESK LANGELOE RESK LANGELOE RESK LANGELOE RESK LANGELOE RESK LANGELOE RESK LANGELOE RESK LANGELOE DAM FLOOD COLLECTION COLLEC	LANDSLIDE HAZARD ZONATION		Cluster 7
LANGELDE HAZARD LANGELDE HERK LANGELDE REK LANGELDE REK LANGELDE MAN FLOOD LANGELDE DAM FLOOD Class FLOOD FL	EARTHQUAKE-TRIGGERED LANDSLIDES		
LANGELDE PREDICTION  VALUEATION  VALUEATION  VALUEATION  VALUEATION  CARACE  VALUEATION  CARACE  CARAC	LANDSLIDE HAZARD	28	
UNLIDATION       40       Image and the second seco	LANDSLIDE RISK	58	
BLUEMANNE LANDELDE       1       Image: Construction of the second of the secon	VALIDATION		
Interval       10	SUBMARINE LANDSLIDE		Cluster 8
PLOOD       00       00       00       00       000			
ULAY       61       Cluster 10         ITAZAND MAP       74         ITAZAND MAP<	FLOOD		Cluster 9
Integer       02       0       Claster 10         Integer       02       0       Claster 10         Integer       0       0       0         Integer       0       0       0       0         Integer       0       0       0       0       0         Integer       0       0       0       0       0       0         Integer       0       0       0       0       0       0       0         Integer       0       <			
NINE MANAGEMENT MATURAL HAZAROS MAGE MUXUMENT MATURAL HAZAROS MAGE MUXUMENT MARTURAL HAZAROS MAGE MUXUMENT SARUTY SARU	CREEP	02	Cluster 10
NATE INCURENT 1424.HAZANDE 22 MASE NOVEMENT 24 MASE NOVEMENT 24 BLORES NOTES 12 BLORES NOT 25 BLORES NOT 25 BLORES NOT 25 BLORES NOT 25 BLORE FALLINE 00 DENDROGORMONITIES 00 DENDROGORMONIT	HAZARD MAP		
DEGRONTIFICATION RINK ASSESSMENT RATIFICATION RANAWERA MODEL HAZARD ASSESSMENT HAZARD ASSESS HAZARD ASSESSMENT HAZARD ASSESS HAZARD ASSE	RISK MANAGEMENT		
Risk ASSESSMENT SATTHOLARS S			
IL CATES 3 1 1 1 1 1 1 1 1 1 1 1 1 1 1 1 1 1 1	GEOMORPHOLOGY		
NUMERICAL MODEL HAZARD ASSESSMENT ETABLISTY ACOUST OF GIVENTY CONSTRUCTION MERCINATION DEFORMATION MERCINATION DESCRIPTION DES	EARTHQUAKE	7	
In Addition of the second seco			-
PACTOR OF SAVETY PACTOR OF SAVETY BLOWE FAILURE DEPORTORESAND PRESIDE FLOW DEPORTORESAND PRESIDE AVAILABLE PRESIDE AVAILABLE DEPORTORESAND PRESIDE AVAILABLE DEPORTORESAND PRESIDE AVAILABLE DEPORTORESAND PRESIDE AVAILABLE PRESIDE AVAILABLE PRESID		42	Cluster 11
BLORE FALLURE WATTERNG GEROMATION DENORGOSES INTERNO DENORGOSES INTERNO BEDMENT VELO BEDMENT VEL	STABILITY	62	
Market Stering       71 <td></td> <td></td> <td></td>			
PRECIPITATION DENORGES INCERTION DENORGE AVAILANCE DENORGE AVAILANCE DENORGE AVAILANCE DENORGE AVAILANCE DENORGE AVAILANCE DENORGE AVAILANCE DENORGE AVAILANCE DENORGE AVAILANCE BEALLOW AVAILANCE DENORGE AVAILANCE THALLOW AVAILANCE DENORGE AVAILANCE THREE GOADINGS AVE THREE GOADINGS AVE THREE AVAILANCE DENORGE AVERTAGE THREE AVAILANCE DENORGE AVERTAGE THREE AVAILANCE DENORGE AVERTAGE THREE AVAILANCE DENORGE AVERTAGE THREE AVAILANCE THREE AVAILANCE DENORGE AVERTAGE THREE AVAILANCE THREE AVAI	WEATHERING	71	
DEFINITION OF ALLANDELLOS BEDINEST VER DUE DU BEDINEST VER DUE DU BEDINEST AND UNDER BEDINEST AND UNDE			
SEDEMENT VIELD     00     0	DENDROGEOMORPHOLOGY		
NOCK AVALANCHE     0     0     0     0       DEBRIE AVALANCHE     0     0     0     0       LUGUEFACTON     0     0     0     0       BLOE STABLIY     1     0     0     0       BLOE STABLIY     0     0     0     0       BLOE STABLIY     0     0     0     0       SAPETY FACTOR     0     0     0     0       SARATAL     0     0     0     0       SARATALOW LONDELSE     2     0     0     0       FAIL HE MICHANEN     0     0     0     0       THEE CONGES RESERVOR     0     0     0     0			
LIGUERAVALANCHE 40 LIGUERAVALANCHE 60 HORE INTEGRIAME HIGHERAVALANDELOE BEARLY VANALYSIS FOR EXAMPTON HIGHERAVENT MALLYSIS FOR EXAMPTON HIGHERAVENT MALLYSIS HIGHERAVENT MALLYSIS HIGHERAV	ROCK AVALANCHE		
LORE INTEGLIATE LANGENT ACTION Cluster 13 Cluster 14 Cluster 14 Cluster 14 Cluster 15 Cl	DEBRIS AVALANCHE		
BLORE STABLITY SHEAR STRENGTH GROUNDOWATER Claster 12 Claster 13 Claster 13 Claster 13 Claster 13 Claster 13 Claster 13 Claster 13 Claster 13 Claster 14 Claster 13 Claster 14 Claster 13 Claster 14 Claster 14 Claster 14 Claster 15 Claster 14 Claster 15 Claster	LIQUEFACTION		
BI-LEAR STRENGTH 42 GROUNDWATER 62 EARPEY FACTOR MANYALL PRESIDE EARLOW LANGELORE 2 EARLOW LANGELORE 2 EARLOW LANGELORE 2 EARLOW LANGELORE 2 EARLOW LANGELORE 3 PUBLIC MONTORING 5 THREE GONGE RESERVOR DISPLACEMENT PRECEDENCE Cluster 14 THREE GONGE RESERVOR DISPLACEMENT PRECEDENCE Cluster 15 Cluster 15	SLOPE STABILITY		Cluster 12
Image: Section Sectin Sectin Section Section Section Section Section Section Section	SHEAR STRENGTH		
MANYALL INFL'TRATION     76       UNSACTUATIO SIG.     60       MANYALL INFL'ITATION     76       MANYALL THE SIGLE     60       MANYALL THE SIGLE     70       MANYALL THE SIGLE     70       CLIMATE CHANGE     70       PRILO MONITORINO     70       PRILO MONITORINO     70       PRILO MONITORINO     70       PRILO MONITORINO     70       DIMINIACIMANTI THEORYTON	SAFETY FACTOR		
BIALLOW LANGELIGES  IMANIFALL HREEHOLD  AND FALL HREEHOLD  Cluster 13  Cluster 13  Cluster 13  Cluster 13  Cluster 14  Cluster	RAINFALL INFILTRATION		
AND FALL THEESINGS EVENT AND EVENT STORES ST	SHALLOW LANDSLIDES		
RADILY VARIANCE STEM 30 PORT AVERATE PRESENTATION PRED MONTH PRESENTATION PRED MONTH PRESENTATION PRED MONTH PRESENTATION PRED MONTH PRESENTATION PRED MONTH PRESENTATION PRED MONTH PRESENTATION PRESENTATE LANDELDE ELECTRICAL RESENTATION ELECTRICAL RESENTATION	RAINFALL THRESHOLD		
PARTIC PRESENTE ANALYSIS PALINE MICHANISAL PALINE MICHANISA PALINE MICHANISA PAL			Cluster 13
MAINPALL-INDUCED LANGELOBE     38 <td>PORE WATER PRESSURE</td> <td>67</td> <td></td>	PORE WATER PRESSURE	67	
DIREFLACEMENT PREDICTION 0 CLIMITE 10 CLIMIT	RAINFALL-INDUCED LANDSLIDE		
DIREFLACEMENT PREDICTION 0 CLIMITE 10 CLIMIT	THREE GORGES RESERVOIR	50	
PROPRESENTED LANDSLIDE PROPRESENTED LANDSLIDE DESISTENTED LANDSLIDE LANDSCARE EVOLUTION CONSTITU	DISPLACEMENT PREDICTION		Cluster 14
PROGRESSIVE FAILURE DERIV-SEATURE 01 DERIV-SEATURE ANDRUGE DERIV-SEATURE ANDRUGE DERIV-SEATURE ANDRUGE CONSTRUCTION TO MODORAPHY (EPY) 34 LELECTRICAL RESISTIVITY ANALYSIS 00000000000000000000000000000000000			
LANDSCAPE EVOLUTION 00	PROGRESSIVE FAILURE		
LLECTRICAL RESISTVITY TOMOGRAPHY (ENT) 34 LORES LANDBLIDE STABLITY ANALYSIS 40 PIATE ELEMENT METTICD ERNERTIVITY ANALYSIS 9 9 9		44	
Lotes Landelloe 70 STABILITY ANALYSIS 40 FINITE ELEMENT METHOD 73 INUMERICAL SIMULATION 30 EENEITYTY ANALYSIS 92	ELECTRICAL RESISTIVITY TOMOGRAPHY (ERT)	34	
rivate element method 73	LOESS LANDSLIDE	78	Cluster 15
NUMERICAL SIMULATION 30 SENSITIVITY ANALYSIS 03			
D D	NUMERICAL SIMULATION	30	
	SENSITIVITY ANALYSIS	• • •	

Figure 2. Landslide clustering dendrogram based on cluster analysis

Cluster	Table 3. Clustering of landslide based on cluster an		
Number	Keywords	of Keywords	
1	Geographic Information Systems (GIS); Remote Sensing; Fuzzy Logic; Analytic Hierarchy Process	5	
	(AHP); Susceptibility Map;		
2	Logistic Regression (LR); Frequency Ratio (FR); Landslide Susceptibility; Weight of Evidence	4	
3	Machine Learning; Random Forest; Artificial Neural Network (ANN); Support Vector Machine (SVM); Landslide Susceptibility Map; Support Vector Machine	6	
4	Monitoring; Displacement; Global Positioning System (GPS); Interferometric Synthetic Aperture Radar (INSAR); Synthetic Aperture Radar (SAR); Landslide Monitoring; Differential Interferometry Synthetic Aperture Radar (DINSAR)	7	
5	Unmanned Aerial Vehicle (UAV); Photogrammetry; Landslide Mapping; SAR Interferometry; Light Detection and Ranging (LIDAR); Landslide Detection; Digital Elevation Model (DEM); Change Detection	8	
6	Landslide Inventory; Topography; Earthquake- Induced Landslide	3	
7	Susceptibility; Vulnerability; Mapping; Landslide Hazard Zonation; Earthquake-Triggered Landslides; Landslide Susceptibility Assessment; Landslide Hazards; Landslide Risk; Landslide Prediction; Validation	10	
8	Submarine Landslide; Tsunami	2	
9	Landslide Dam; Flood; Erosion	3	
10	Clay; Creep	2	
11	Hazard Map; Risk Management; Natural Hazards; Mass Movement; Geomorphology; Risk Assessment; Earthquake; Slopes; Numerical Model; Hazard Assessment; Stability; Factor Of Safety; Slope Failure; Weathering; Deformation; Precipitation; Dendrogeomorphology; Debris Flow; Sediment Yield; Rock Avalanche; Debris Avalanche	21	
12	Liquefaction; Pore Pressure; Slope Stability; Shear Strength; Groundwater; Safety Factor	6	
13	Rainfall Infiltration; Unsaturated Soil; Shallow Landslides; Rainfall Threshold; Early Warning System (EWS); Climate Change; Pore Water Pressure; Rainfall-Induced Landslide; Field Monitoring	9	
14	Three Gorges Reservoir; Displacement Prediction	2	
15	Rainfall; Failure Mechanisms; Progressive Failure; Deep-Seated Landslide; Landscape Evolution; Electrical Resistivity Tomography (ERT); Loess Landslide; Sensitivity Analysis; Finite Element Method (FEM); Numerical Simulation; Stability Analysis	11	

Knowledge- Research Studies
Journal of Knowledge-Research Studies

Vol 2

Issue 1

Serial Number 3

2023

This broad array of 21 keywords aligns with the modeling of landslide dynamics and hazard. Cluster 12: This topic concerns the role of groundwater hydrodynamics of soil in the production of landslides. Cluster 13: Like Cluster 12, this cluster studies the processes behind precipitation-induced landslides. Cluster 14: A narrowly focused cluster reflects research on the landslide-inducing impacts of the Three Gorges Reservoir project in China (Junwei et al., 2020). Cluster 15: This group is akin to Cluster 13, but its focus is on computer simulation and modeling of the role of precipitation in landslide genesis.

#### 3-4. Density and centrality and a strategic diagram of the clusters

Using UCINET for each of the fifteen clusters, a large matrix and a correlation matrix were created. The mean, centrality, rank, and network density (or the internal communication power) of each cluster were calculated following the methods of Borgatti and Everett (Borgatti and Everett, 2006)(Table 4).

Clusters	Centrality	Density
Cluster 1	42.6667	21.9
Cluster 2	14.6667	25.3333
Cluster 3	5.5	4.3333
Cluster 4	2.5	2.381
Cluster 5	2.6667	1.4286
Cluster 6	1.5	3
Cluster 7	1.0278	0.8444
Cluster 8	1	34
Cluster 9	2	5.3333
Cluster 10	1	3
Cluster 11	1.1395	0.619
Cluster 12	4	2.3333
Cluster 13	2.7143	1.8889
Cluster 14	1	4
Cluster 15	1.6667	0.8364
Total	85.0484	111.2315
Average	5.669893	7.415433

#### Table 4. Density and centrality of the clusters from co-word analysis

Clusters 1, 2, and 3 have the highest centralities, and 8, 2, and 1 have the highest densities. Density and centrality are network measurement methods (Wasserman and Faust, 1994).

The centrality and density of all 15 clusters were also mapped in a strategic diagram (Figure 3). The horizontal axis of this matrix is the degree of centrality, and the vertical axis is density. The first quadrant contains coherent and central clusters. The second quadrant contains coherent but separated clusters. The third quadrant includes emerging or declining clusters, and the fourth quadrant is clusters that have not yet matured, but may become primary foci (Melcer et al., 2015).

The higher the centrality of a cluster, the more criticaland central to the subject area the cluster is. A higher cluster density indicates has a greater capacity for longevity and development. The internal relationship between clusters is also measured by density (Liu et al., 2012a; Liu, Hu, and Wang, 2012b; Law et al., 1988; Soheili, Shaban, and Khasseh, 2016). Cluster 8 is the densest (34), and the most central is Cluster 1 (42.6667). The origin of the strategic diagram is based on the means of centrality and density, which are located at 5.669893 on the x-axis and at 7.415433 on the y-axis. Clusters 1 and 2 are in Quadrant 1, and cluster 8 is in Quadrant 2 clusters 3, 4, 5, 6, 7, 9, 10, 11, 12, 13, 14, and 15 are in Quadrant 3. There are no clusters in quadrant 4.

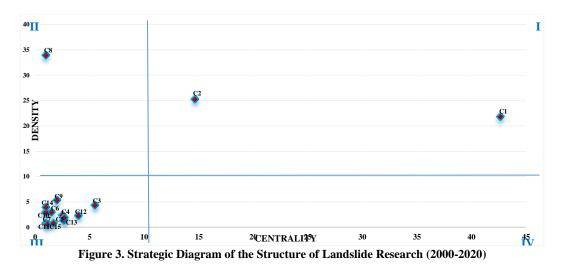


Journal of Knowledge-Research Studies (JKRS)

Vol 2

Issue 1

Serial Number 3



Co-word analysis enables an accurate visualization of the internal and external structures of the relationships between themes. Social network analysis and cluster analysis are two of the most common methods used in co-word study and provide micro- and macro-perspectives of research networks and domains, research hotspots, and subject evolution rules (Zhu and Zhang, 2020). Accordingly, in this study, the structures of the concepts and topics in landslide research can be identified, emerging issues can be exposed, and hidden conceptual relationships can be revealed over 20 years (2000–2020).

# **4.**Conclusion

The results show that "geographic information systems (GIS)" was the most common keyword in landslide research from 2000 to 2020. The above result is precisely consistent with the results of Lima et al.'s (2022). This is not surprising, considering that most researchers use information systems to compile, process, and analyze their data. Hierarchical clustering can reveal the intellectual structure of landslide research. Here the process led to the emergence of 15 thematic clusters. Cluster 11, the most significant thematic cluster, contains 21 keywords. The other topics found in the remaining 14 clusters are: "mapping landslide sensitivity with GIS," "landslide susceptibility," "landslide susceptibility prediction," "machine learning models for landslide susceptibility mapping," "technologies used for monitoring and detecting landslides," "digital imaging and mapping for landslide monitoring," "landslide morphology and earthquakes," "zonal analyses of landslide risk, hazard, and vulnerability," "underwater landslides and tsunami," "hydro-geomorphological consequences of landslides," "low energy, slowly moving landslides," "groundwater hydrodynamics of soil in the production of landslides," "the processes behind precipitation-induced landslides," "the landslide-inducing impacts of the Three Gorges Reservoir," and "simulation and modeling the role of precipitation in landslide genesis." In Yang et al.'s (2022) research, 14 clusters were identified, and topics such as "debris flow," "underlying surface structure," and "rainfall" were identified as research hotspots.

This study revealed that between 2000 and 2020, the top keywords in landslide research were "GIS" and "landslide susceptibility." Yang et al.'s (2019), study indicated that "landslide susceptibility analysis" and "machine-learning methods" were at the top. The similar sets emphasize the popularity of the two topics "susceptibility" and "modeling/mapping." Increasing numbers of landslide disasters and rising economic losses and casualties have made clear the need for landslide inventories and effective methods of modeling with GIS and machine learning (Milia MFederico, 2021and also studied thematic clusters related to "Renewable Energy Research" based on the evidence indexed in Scopus between 1992 and 2016.



Journal of Knowledge-Research Studies (JKRS)

Vol 2

Issue 1

Serial Number 3

According to the results of Table 3, clusters 8, 2, and 1 have the highest density, so they have more internal coherence and correlation. Clusters 1, 2, and 3 are the most centralized, so the topics of these clusters have several relationships with other nodes, have higher centrality and power, and have an essential place in the network. Cluster 8 has the highest density can be seen among the keywords of cluster 8, and the most centrality can be seen in Cluster 1.

The results of the strategic diagram indicate that clusters 1 and 2 (GIS mapping and landslide susceptibility mapping in GIS) share the core of landslide research today (Bahrami, Hassani, and Maghsoudi, 2020). Mapping landslide susceptibility is a fundamental and essential step toward the comprehensive management of landslide hazards (Arabameri et al., 2020). The subjects of these two clusters are the primary, mature, central, and developed themes that play an essential role in landslides. At the same time highly focused clusters like Cluster 8 (submarine landslides) are well-developed but specialized and isolated. This cluster has a high internal coherence but has weak relationships with the other clusters in the network. The clusters in quadrant 3 are topics in the emerging or declining portions of the network. The density and centrality of these clusters are also low. Therefore, some emerging missions have been designed to promote and mature the various research areas, but others may eventually decline.

Researchers have always worked on the landslide susceptibility model, which is one of the most popular keywords. Although this is not a new phenomenon, it has not been neglected. The preparation of susceptibility mapping is an essential step in landslide's comprehensive risk management (Arabameri et al., 2020), which has been considered by researchers (clusters 1 and 2).

Today, machine learning models, such as ANN and SVM, are the focus of attention for landslide susceptibility mapping because they can be hybridized (Luo et al., 2019). Landslide monitoring is a significant breakthrough in geodetic surveying technology that has made it possible to measure and monitor terrestrial metamorphosis more accurately, efficiently, and expertly (Reyes-Carmona et al., 2020)(Cluster 4). LIDAR, DEM, and photogrammetry are digital technologies used to prepare imagery. Today, radar is used to generate ground-thrust maps (Seif and Mahmoodi, 2014; Borrelli, Conforti and Mercuri, 2019). Digital technologies, like digital photogrammetry, are used in landslide hazard analyses (Seif and Mahmoodi, 2014; Borrelli, Conforti and Preparation of landslide distribution maps of these types (Kornejady, Ownegh, and Sadoddin, 2015). Landslide distribution maps will always be necessary because there are always zones of hazard and risk that are caused by either natural factors or human activities. Also, Landslide prediction is one of the complicated topics recognized by the global scientific community (Yang et al., 2022)(Cluster 7).

The most significant landslide-influencing factors are rainfall amounts, seismic activities, construction projects, and soil type. When there is a lack of vegetation at landslide locations, the events can increase their extent and severity. The challenge to address these issues has drawn many scholars into geotechnics and soil mechanics. Statistical analysis, simulation, and computer modeling of landslides (Cluster 15) are another scholars focus. The **fourth quadrant** of the strategic diagram is empty; there are no clusters we would consider comprehensive, extensive, or immature issues.

The results of this study are in line with landslide studies by Yang et al. (2019), and Matjaž. (2018a; 2017b). Accordingly, the results of this scientometric study are consistent with the strategic hierarchy clustering of the strategic diagram and the co-word analysis of international studies undertaken by Danesh and Ghavidel (2020a; 2020b) and Giannakos et al. (2020).

Using scientometric tools and technics, the intellectual structure governing landslide research is revealed by 15 conceptual clusters. The maturity and coherence of each cluster in the strategic diagram display the global trends and The intellectual design of researchers in



Journal of Knowledge-Research Studies (JKRS)

Vol 2

Issue 1

Serial Number 3

landslide research. Cluster analysis and co-occurrence matrix can express and reflect the connection (hidden conceptual relationships) of high-frequency keywords in research. Keywords in a cluster are close in concept. This paper has also explored the complex relationships governing international studies, illuminates angles, highlights research gaps, and leads scholars and analyses. These results will pave the paths forward for planners and policymakers in organizations and centers actively addressing landslide management's strategic plans. Subsequent studies could focus on the examination of the networks of collaboration between centers and researchers, and their impacts on decision-making.

Nevertheless, there are some limitations to our study. First, English sources were selected only. Second, perhaps with other synonyms for the subject of landslide, there was content that may not have been considered because we used common words under the supervision of experts. The choice of 20 years was to be able to express the latest developments in the subject area, but there is a kind of limitation to the present research.

## **5.ACKNOWLEDGEMENT**

The authors of this article would like to thank the specialists in Landslides for expressing valuable views and comments.

#### **6.References**

- Abuzied, S., Ibrahim, S., Kaiser, M., Saleema, T. (2016). Geospatial susceptibility mapping of earthquake-induced landslides in Nuweiba area, Gulf of Aqaba, Egypt. *Journal of Mountain Science (J. Mt. Sci)*, 13, 1286–1303. doi: 10.1007/s11629-015-3441-x.
- Ahmadi, H., Osareh, F. (2017). Co-word Analysis Concept, Definition, and Application. National Studies on Librarianship and Information Organization, 28(1), 125-145. [In Persian] <u>http://nastinfo.nlai.ir/article\_1132.html</u>
- Analytics, [database on the Internet]. (2020). Web of Science platform: Web of Science: Summary of Coverage. [Accessed on 18 March 2020]. Available from: https: //clarivate.libguides.com/webofscienceplatform/coverage.
- Arabameri, A., Saha, S., Roy, J., Chen, W., Blaschke, T., Tien Bui, D. (2020). Landslide Susceptibility Evaluation and Management Using Different Machine Learning Methods in The Gallicash River Watershed, Iran. *Remote Sensing*, 12(3), 475. doi.org/10.3390/rs12030475
- Bailey, G.N., Reynolds, S.C., King, G.C. (2011). Landscapes of human evolution: models and methods of tectonic geomorphology and the reconstruction of hominin landscapes. *Journal of human* evolution., 60(3), 257-80. doi: 10.1016/j.jhevol.2010.01.004
- Bahrami, Y., Hassani, H., Maghsoudi, A. (2020). Landslide susceptibility mapping using AHP and fuzzy methods in the Gilan province, Iran. *GeoJournal*, 86(6), 1797-1816. doi.org/10.1007/s10708-020-10162-y
- Bigdeloo, E., Makkizadeh, F. (2019). Intellectual structure of knowledge in Andrology field (2008 to 2017): A Co-word analysis. *International Journal of Reproductive BioMedicine (Iranian Journal of Reproductive Medicine)*, 17(5), 349- 360. doi.org/10.18502/ijrm.v17i5.4602 URL: http://ijrm.ir/article-1-1518-en.html
- Birkle, C., Pendlebury, D.A., Schnell, J., Adams, J. (2020). Web of Science as a data source for research on scientific and scholarly activity. *Quantitative Science Studies*, 1(1), 363–376. doi.org/10.1162/qss\_a\_00018
- Bovi, R.C., Romanelli, J.P., Caneppele, B.F., Cooper, M. (2022).Global trends in dendrogeomorphology: A bibliometric assessment of research outputs, *CATENA*,210: 1-14. doi: 10.1016/j.catena.2021.105921
- Borgatti, S.P., Everett, M.G. (2006). A graph-theoretic perspective on centrality. *Social Networks*, 28(4), 466-84. doi.org/10.1016/j.socnet.2005.11.005
- Borrelli, L., Conforti, M., Mercuri, M. (2019). LiDAR and UAV System Data to Analyze Recent Morphological Changes of a Small Drainage Basin. *ISPRS Int. J. Geo-Inf.*, 8(2), 536, 1-11. doi.org/10.3390/ijgi8120536



Journal of Knowledge-Research Studies (JKRS)

Vol 2

Issue 1

Serial Number 3

- Callon, M., Courtial, J.P., Turner, W.A., Bauin, S. (1983). From translations to problematic networks: An introduction to co-word analysis. *Information (International Social Science Council)*, 22(2), 191-235. doi.org/10.1177/053901883022002003
- Callon, M., Courtial, J.P., Laville, F. (1991). Co-word analysis as a tool for describing the network of interactions between basic and technological research: The case of polymer chemistry. *Scientometrics*, 22(1), 155-205. doi.org/10.1007/BF02019280
- Danesh, F., Ghavidel, S. (2020a). Visualizing Human Papillomavirus Conceptual Network Evolution: A Global View. *Health Information Management*, 16(6), 1-7. [In Persian] doi.org/10.22122/him.v16i6.3990

Danesh, F., Ghavidel, S. (2019b). Visualizing the Clusters and Dynamics of HPV Research Area. *Iran J Med Microbiol*, 13(4), 266-278. doi: 10.30699/ijmm.13.4.266

- Ding, Y., Chowdhury, G.G., Foo, S. (2001). Bibliometric cartography of information retrieval research by using co-word analysis. *Information processing & management*, 37(6), 817-842. Doi:10.1016/S0306-4573(00)00051-0
- Emmer, A. (2018). Geographies and Scientometrics of Research on Natural Hazards. *Geosciences*, 8, 382. doi: 10.3390/geosciences8100382
- Forbes, L.K., Walters, S.J., Farrow, D.E. (2020). Instability of a dense seepage layer on a sloping boundary. *Journal of Fluid Mechanics* (J. Fluid Mech), 886, 1-34. doi: 10.1017/jfm.2019.1068
- Gall, M., Nguyen, K.H., Cutter, S.L. (2015). Integrated research on disaster risk: Is it really integrated?. International Journal of Disaster Risk Reduction, 12, 255–67. doi:10.1016/j.ijdrr.2015.01.010
- Giannakos, M., Papamitsiou, Z., Markopoulos, P., Read, J., Hourcade, J.P. (2020). Mapping childcomputer interaction research through co-word analysis, International Journal of Child-Computer Interaction. *International Journal of Child-Computer Interaction*, 1-42. doi: 10.1016/j.ijcci.2020.100165
- Günther, A., Reichenbach, P., Malet, J.P., Van Den Eeckhaut, M., Hervás, J., Dashwood, C., Guzzetti, F. (2012). Tier-based approaches for landslide susceptibility assessment in Europe. *Landslides*, 10(5), 529–546. doi: 10.1007/s10346-012-0349-1
- He, Q. (1999). Knowledge discovery through co-word analysis. *Library Trends*, 48(1), 133-59. https://hdl.handle.net/2142/8267
- Hess, D.M., Leshchinsky, B.A., Bunn, M., Mason, H.B., Olsen, M.J. (2017). A simplified threedimensional shallow landslide susceptibility framework considering topography and seismicity. *Landslides*, 1–21. doi: 10.1007/s10346-017-0810-2
- Hu, C.P., Hu, J.M., Deng, S.L., Liu, Y. (2013). A co-word analysis of library and information science in China. *Scientometrics*, 97(2), 369- 382. doi: 10.1007/s11192-013-1076-7
- Junwei, M., Xiaoxu, N., Huiming, T., et al. (2020). Displacement Prediction of a Complex Landslide in the Three Gorges Reservoir Area (China) Using a Hybrid Computational Intelligence Approach. *Complexity*, 1, 1-15. doi: 10.1155/2020/2624547
- Kumar, S., Jan, J.M. (2012). Discovering Knowledge Landscapes: An Epistemic Analysis of Business and Management Field in Malaysia. *Procedia-Social and Behavioral Sciences*, 65, 1027-1032. doi: 10.1016/j.sbspro.2012.11.237
- Kornejady, A., Ownegh, M., Sadoddin, A. (2015). Landslide Risk and Hazard Zonation. Journal of Emergency Management, 4(1), 51-62. doi: <u>20.1001.1.23453915.1394.4.1.4.2</u>
- Law, J., Bauin, S., Courtial, J., Whittaker, J. (1988). Policy and the mapping of scientific change: A coword analysis of research into environmental acidification. *Scientometrics*, 14(3-4), 251-64. doi: <u>10.1007/BF02020078</u>
- Lee, B., Jeong, Y.I. (2008). Mapping Korea's national R&D domain of robot technology by using the co-word analysis. *Scientometrics*, 77(1), 3-19. doi: 10.1007/s11192-007-1819-4
- Li, L., Liu, Y., Zhu, H., Ying, S., Luo, Q.,...& Shen, H.A. (2017). bibliometric and visual analysis of global geo-ontology research. *Computers & Geosciences*, 99, 1-10. <u>doi:</u> 10.1016/j.cageo.2016.10.006
- Liao, H.C., Tang, M., Luo, L., Li, C.Y., Chiclana, F., Zeng, X.J. (2018). A bibliometric analysis and visualization of medical big data research. *Sustainability*, 10(2), 166. doi: 10.3390/su10010166
- Liu, X., Zhan, F.B., Hong, S., et al. (2012a). A bibliometric study of earthquake research: 1900– 2010. Scientometrics, 92, 747–765. doi: 10.1007/s11192-011-0599-z



Journal of Knowledge-Research Studies (JKRS)

Vol 2

Issue 1

Serial Number 3

- Liu, G.Y., Hu, J.M., Wang, H.L. (2012b). A co-word analysis of digital library field in China. Scientometrics, 91(1), 203-217. doi: 10.1007/s11192-011-0586-4
- Luo, X., Lin, F., Zhu, S., Yu, M., Zhang, Z., Meng, L., et al. (2019). Mine landslide susceptibility assessment using IVM, ANN and SVM models considering the contribution of affecting factors. *PLoS ONE*, 14(4), e0215134. doi: 10.1371/journal.pone.0215134
- Makkizadeh, F. (2019). Intellectual structure of knowledge in Nanomedicine field (2009 to 2018): A Co-Word Analysis. *Nanomedicine Research Journal*, 4(2), 101-110. doi: 10.22034/nmrj.2019.02.007.
- Melcer, E., Nguyen, T.H.D, Chen, Z., Canossa, A., El-Nasr, M.S., Isbister, K. (2015). Games research today: Analyzing the academic landscape, 2000-2014. The 10th International Conference on the Foundations of Digital Games. Pacific Grove, USA, June 22-25. https://www.researchgate.net/publication/278678569
- Matjaž, M. (2018). The bibliometric impact of books published by the International Consortium on Landslides. *Landslides*, 15, 1459–1482. doi: 10.1007/s10346-018-1019-8
- Matjaž, M. (2017). Landslides: a top international journal in geological engineering and engineering geology?. *Landslides*, 14, 1827–1838. doi: 10.1007/s10346-017-0869-9
- Milia MFederico, M. (2021). Global trends, Local threads. The Thematic Orientation of Renewable Energy Research in Mexico and Argentina between 1992 and 2016. *Journal of Scientometric Research*, 10(1s), 32-45. doi: 10.5530/jscires.10.1s.20
- Mostafa, M. (2020). A knowledge domain visualization review of thirty years of halal food research: Themes, trends and knowledge structure. *Trends in Food Science & Technology*. Journal Preproof. doi:10.1016/j.tifs.2020.03.022
- Neff, M.W., Corley, E.A. (2009). Thirty-five years and 160,000 articles: A bibliometric exploration of the evolution of ecology. *Scientometrics*, 80(3), 657-682. doi: 10.1007/s11192-008-2099-3
- Ouyan , W., Wang, Y., Lin, C., He, M., Hao, F., Liu, H., Zhu, W. (2018). Heavy metal loss from agricultural watershed to aquatic system: A scientometrics review. *The science of the total environment*, 637-638, 208-220. doi: 10.1016/j.scitotenv.2018.04.434.
- Penna, D., Borga, M. (2013). Natural Hazards Assessment in Mountainous Terrains of Europe: Landslides and Flash Floods. *Climate Vulnerability*, 5, 229–239. doi: 10.1016/B978-0-12-384703-4.00524-4
- Pourghasemi, H.R., Teimoori Yansari, Z., Panagos, P., Pradhan, B. (2018). Analysis and evaluation of landslide susceptibility: a review on articles published during 2005–2016 (periods of 2005– 2012 and 2013–2016). Arabian Journal of Geosciences (Arab J Geosci), 11, 193-103. doi: 10.1007/s12517-018-3531-5
- Qin, J.H., Wang, J.J., Ye, F.Y. (2019). A Metric Approach to Hot Topics in Biomedicine via Keyword Co-occurrence. *Journal of Data and Information Science*, 4(4), 13-25. doi: 10.2478/jdis-2019-0018
- Reyes-Carmona, C., Barra, A., Galve, J.P., Monserrat, O., Pérez-Peña, J.V., Mateos, R.M., et al. (2020). Sentinel-1 DInSAR for Monitoring Active Landslides in Critical Infrastructures: The Case of the Rules Reservoir (Southern Spain). *Remote Sensing*, 12(5), 809. doi: 10.3390/rs12050809
- Ryan, G.W., Bernard, H.R. (2003). Techniques to Identify Themes Kumar S & Jan. *Field Methods*, 15(1), 85-109. doi: 10.1177/1525822X02239569
- Seif, A., Mahmoodi, T. (2014). Lidar sensors and its applications. Scientific- Research Quarterly of Geographical Data (SEPEHR), 23(89), 72-80. [In Persian] dor: 20.1001.1.25883860.1393.23.89.11.3
- Shen, S., Cheng, C., Yang, J., Yang, S. (2018). Visualized analysis of developing trends and hot topics in natural disaster research. PLOS ONE, 13(1): e0191250. doi: 10.1371/journal.pone.0191250
- Soheili, F., Shaban, A., Khasseh, A. (2016). Intellectual Structure of Knowledge in Information Behavior: A Co-Word Analysis. *Human Information Interaction (Human Info Interact)*, 2(4), 21-36. [In Persian] URL: http://hii.khu.ac.ir/article-)-YFF?-fa.html
- Wasserman, S., Faust, K. (1994). Social network analysis: Methods and applications. Boston: Cambridge University Press. doi: 10.1017/CB09780511815478
- Wang, Y., Liu, W., Li, G., Yan, W., Gao, G. (2019). A Bibliometric Analysis of Soil and Water Conservation in the Loess Tableland-Gully Region of China. *Water*, 11, 20. doi: 10.3390/w11010020



Vol 2

Issue 1

Serial Number 3

- Wang, X., Inaba, M. (2009). Analyzing structures and evolution of digital humanities based on correspondence analysis and co-word analysis. *Art research*, 9, 123-134. doi: 10.34382/00007711
- Wu, X., Chen, X., Zhan, F.B., Hong, S. (2015). Global research trends in landslides during 1991–2014: a bibliometric analysis. *Landslides*, 12, 1215-1226. doi: 10.1016/j.nhres.2022.02.001
- Yaqun, W.U., Shuangshuang, L.I., Junping, Y., Chengbo, W. (2020). Universities and geographical research development in China based on the bibliometrics analysis. *Acta Geographica Sinica*, 75(2), 302-317. doi: 10.11821/dlxb202002007
- Yang, J., Cheng, C.X., Song, C.Q., Shen, S., Ning, X. (2019). Visual analysis of the evolution and focus in a Landslide research field. *Journal of Mountain Science*, 16(5), 991-1004. doi: 10.1007/s11629-018-5280-z
- Yang Z, Liu C, Nie R, Zhang W, Zhang L, Zhang Z, Li W, Liu G, Dai X, Zhang D, Zhang M, Miao S, Fu X, Ren Z, Lu H. (2022). Research on Uncertainty of Landslide Susceptibility Prediction— Bibliometrics and Knowledge Graph Analysis. *Remote Sensing*, 14(16):3879. doi: 10.3390/rs14163879
- Zeinoun, P., Maalouf, F.T., Meho, L.I. (2020). The Arab Region's Contribution to Global Mental Health Research (2009–2018): A Bibliometric Analysis. *Front. Psychiatry*, 11,182. doi: <u>10.3389/fpsyt.2020.00182</u>
- Zhuang, Y., Du, C., Zhang, L., Du, Y., Li, S. (2015). Research trends and hotspots in soil erosion from 1932 to 2013: a literature review. *Scientometrics*, 105, 743–758. doi: 10.1007/s11192-015-1706-3
- Zhu, X., Zhang, Y. Co-word analysis method based on meta-path of subject knowledge network. Scientometrics 123, 753–766 (2020). doi: 10.1007/s11192-020-03400-0
- Zong, Q.J., Shen, H.Z., Yuan, Q.J., Hu, X.W., Hou, Z.P., Deng, S.G. (2013). Doctoral dissertations of Library and Information Science. Scientometrics, Springer;Akadémiai Kia



Vol 2

Issue 1

Serial Number 3